

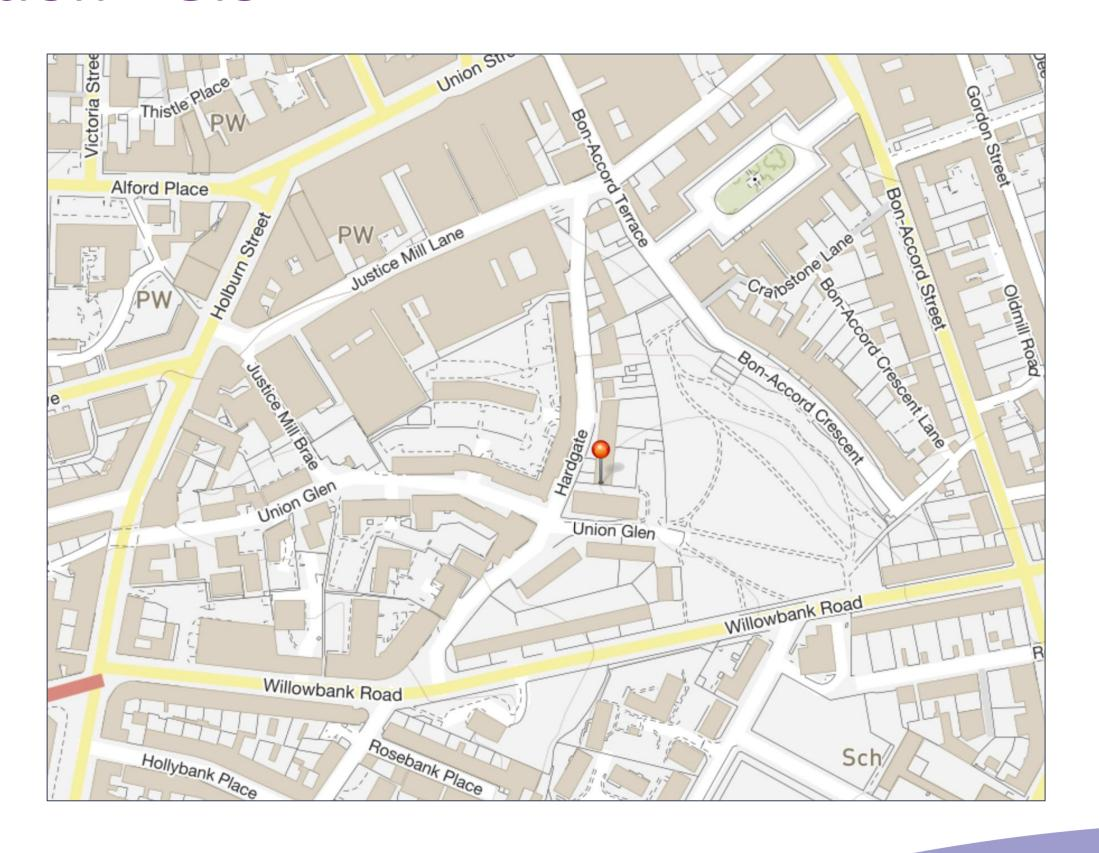
Planning Development Management Committee

Erection of fence, decking and gate to the front (Retrospective)

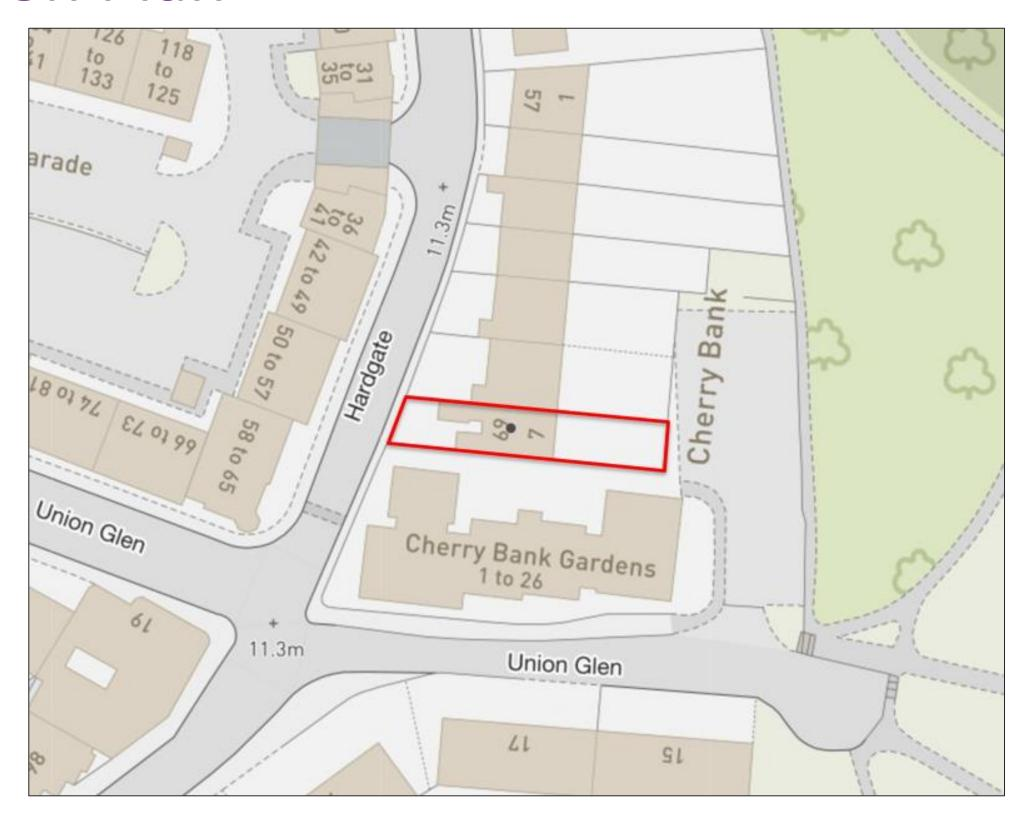
Ground Floor Flat, 69 Hardgate, Aberdeen

Detailed Planning Permission (220622/DPP)

Location - GIS



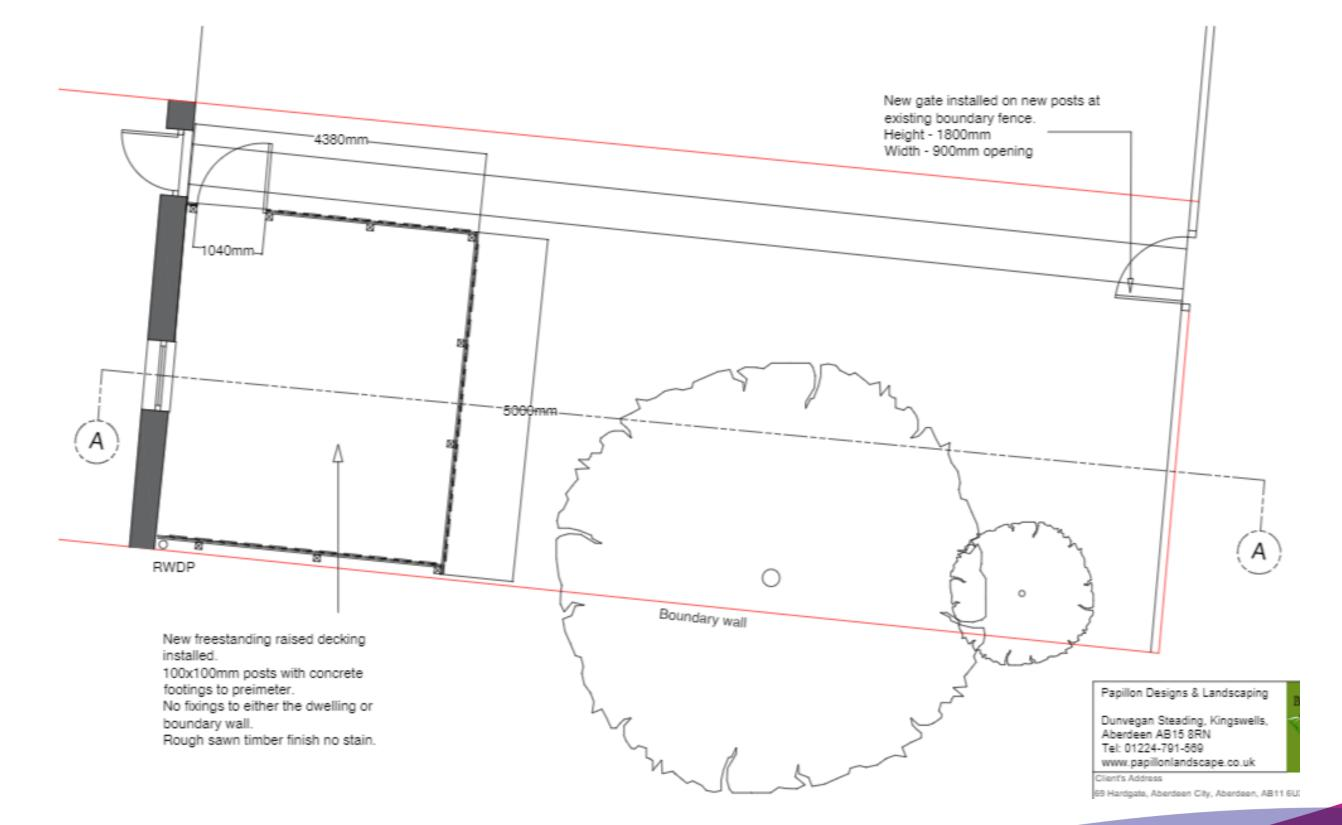
Location Plan



Contextual Aerial View



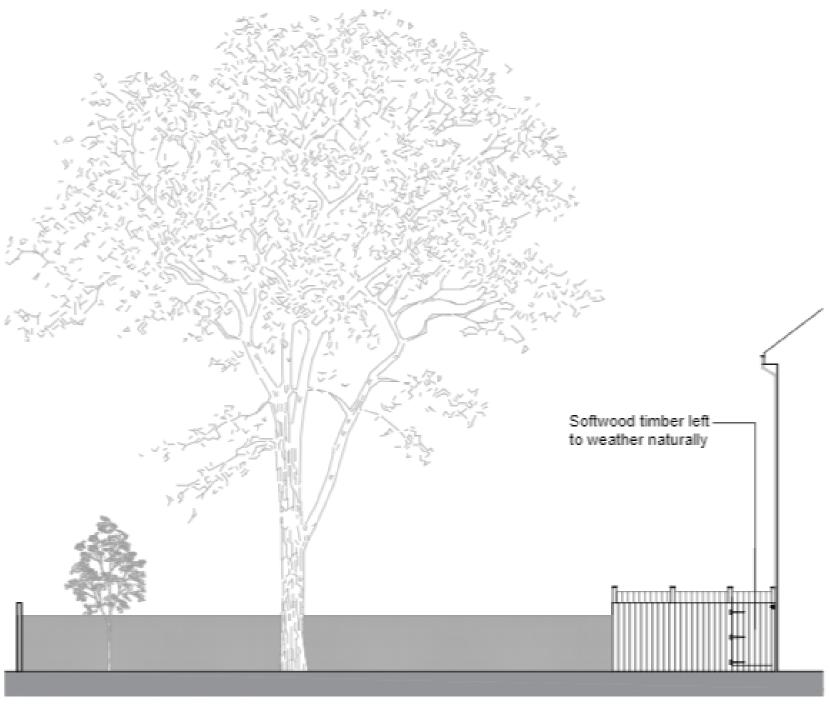
Site Layout Plan



Elevations



East Elevation No

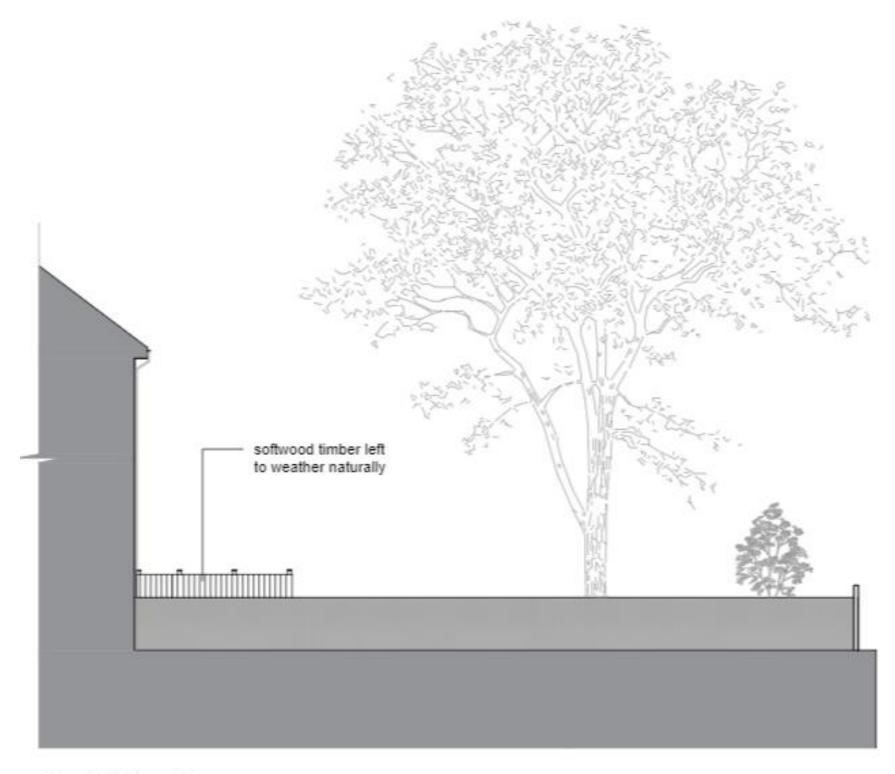


North Elevation

Papillon Designs & Landscaping

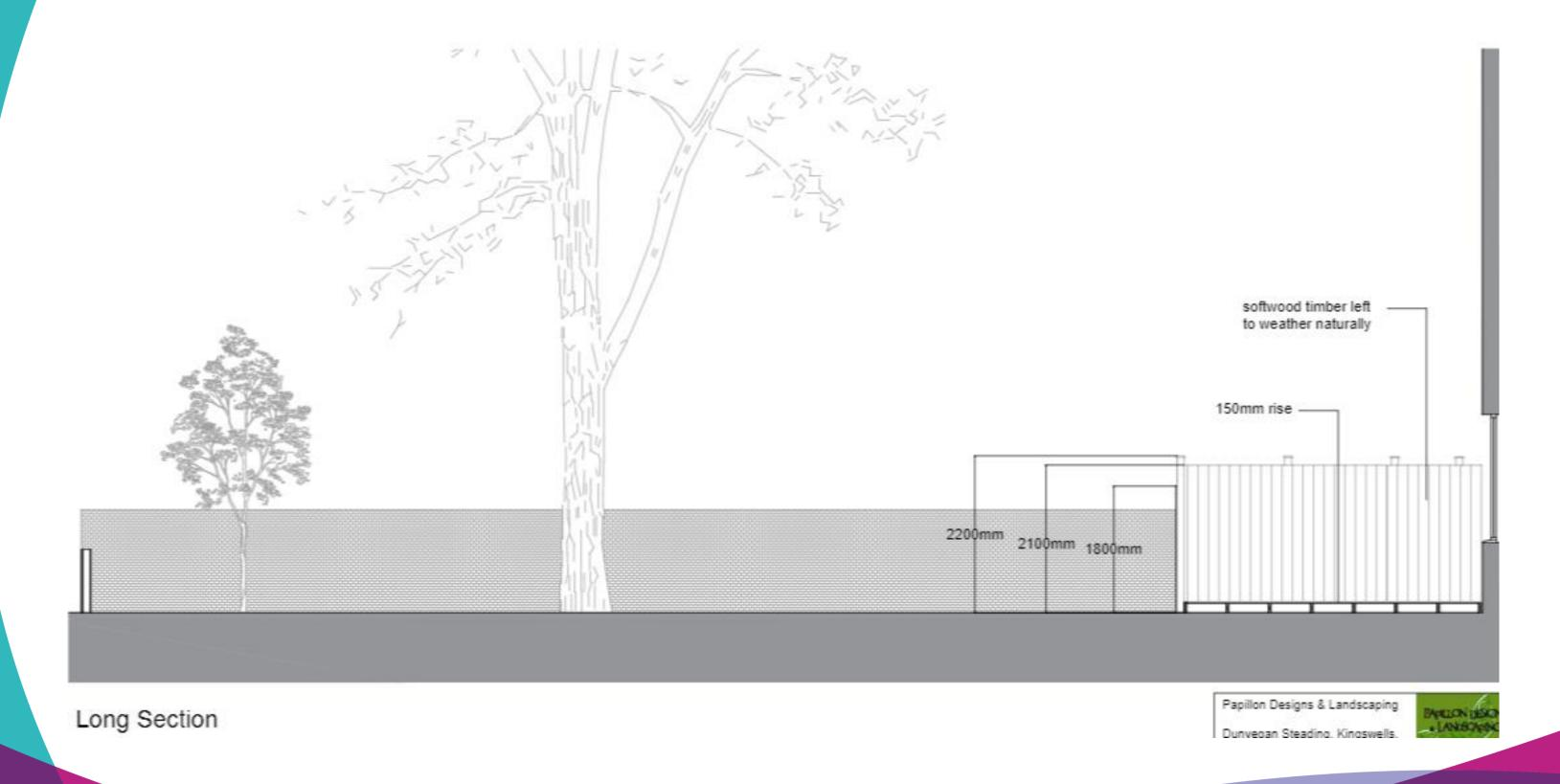


Elevations



South Elevation

Cross-Section



Site Photos





Site Photos







Site Photos

